Bill Bradbury Chair Oregon

Henry Lorenzen Oregon

W. Bill Booth Idaho

James A. Yost Idaho



Jennifer Anders Vice Chair Montana

> Pat Smith Montana

Tom Karier Washington

Phil Rockefeller Washington

July 30, 2013

#### **DECISION MEMORANDUM**

**TO:** Fish and Wildlife Committee Members

**FROM:** Mark Fritsch, Project Implementation Manager

**SUBJECT:** Council decision on Project #2002-059-00, Yankee Fork Salmon River

Restoration, a Columbia Basin Fish Accord project.

**PROPOSED ACTION:** Based on the ISRP review the Council staff recommends that the

Council support the implementation of the Yankee Fork Salmon River

Restoration project.

#### **BUDGETARY/ECONOMIC IMPACTS**

The Accord budget for this project is approximately \$5,177,259 (i.e., ranging from \$72,649 to \$1,725,763 per year) in expense funds for Fiscal Years 2009 through 2018. The current contract associated with this project totals \$252,003 and has a performance period of February 1, 2013 to January 31, 2014. In addition, there is a contract request (CR-252349) for \$200.000 with a start date of September 1, 2013 and an end date of August 31, 2014 for restoration work.

#### **BACKGROUND**

In 2008-2009, the Bonneville Power Administration, the U.S. Army Corps of Engineers, and the U.S. Bureau of Reclamation (the Action Agencies) signed agreements with the Confederated Tribes of the Umatilla Indian Reservation (CTUIR), the Confederated Tribes of the Warm Springs Reservation of Oregon (CTWSRO), the Confederated Tribes and Bands of the Yakama Nation (YN), and the Columbia River Inter-Tribal Fish Commission (CRITFC). The agreement with these Tribes and CRITFC is referred to as the Three Treaty Tribes MOA. The Action Agencies also signed agreements with the Confederated Tribes of the Colville Reservation (CCT), the Shoshone-Bannock Tribes (SBT), and the states of Idaho, Montana, and Washington. These agreements are known as the Columbia Basin Fish Accords (Accords).

As set forth in the guidance document outlining the review process for the Accords, the Council recognizes Bonneville's commitment to Accord projects. The Accords do not, however, alter the

503-222-5161 800-452-5161 Fax: 503-820-2370 Council's responsibilities with respect to independent scientific review of project proposals or the Council's role following such reviews. As with all projects in the Fish and Wildlife Program, Accord projects are subject to review by the Independent Scientific Review Panel (ISRP), and the Council provides funding recommendations based on full consideration of the ISRP's report and the Council's Program.

Activities in the Yankee Fork, as part of the Upper Salmon River projects, have been ongoing in the Program since 2002 (i.e., Project 2002-059-00, *Yankee Fork Salmon River Dredge Tailings Restoration Project*). On November 15, 2006, as part of the FY 2007 -2009 funding recommendation associated with the project, the Council recommended the following.

Fundable in part (qualified). Fund completion of planning work for step submittal to address ISRP concerns<sup>1</sup>. Funding for implementation contingent upon favorable ISRP and Council review.

On June 30, 2008, the Council received from the Shoshone Bannock Tribes the Yankee Fork Floodplain Restoration Project Implementation Plan for 2008 - 2018. The submittal was intended to address the "step review" condition placed on this project as part of the FY 2007 -2009 funding recommendation. On August 21, 2008 the ISRP provided their review (ISRP document 2008-11). The ISRP found that the submittal "*Does Not Meet Scientific Review Criteria*." Shortly after this review, on November 7, 2008, Bonneville entered into a memorandum of agreement (Accord) with the Shoshone-Bannock Tribes that included this project.

On February 16, 2012 a submittal was received from Bonneville for Project #2002-059-00, *Yankee Fork Salmon River Restoration*. The information received from Bonneville indicated that since the last review and with the support of the MOA, the Shoshone-Bannock Tribes has worked with the U.S. Bureau of Reclamation, Trout Unlimited, U.S. Forest Service and the landowner to gather information and refine the original proposal to address the concerns raised by the ISRP. The result was a restructured proposal, intended to not only address the previous ISRP reviews, but to present a refined approach to address restoration needs in the Yankee Fork Salmon River.<sup>2</sup>

The goal of this project is to increase juvenile spring/summer Chinook salmon abundance and survival through increases in suitable habitat (rearing, high flow refugia, riparian and wetland) and increase the physical quality of environmental characteristics. The SBT are pursuing this effort through a multi-year implementation plan. The current submittal is directed at a reach of the Yankee Fork from river mile 3.0 to 6.9 in an action titled Yankee Fork PS3 Side Channel (i.e., Pond Series 2 and Pond Series 3).

On March 21, 2012 the Council received the ISRP review (ISRP document 2012-5). The ISRP found the revised proposal and supporting documents "*Meets Scientific Review Criteria* (*Qualified*). They qualified this review stating that they should review the response to the

<sup>&</sup>lt;sup>1</sup> ISRP document 2006-6.

<sup>&</sup>lt;sup>2</sup> As part of the submittal the SBT requested consideration by the Council to be dismissed from the Three-Step Review Process.

qualifications outlined and detailed in the current review *prior* to implementation. Generally the ISRP requested the following.

- 1. Develop a formal Fish and Wildlife Program proposal for the pond reconstruction actions.
- 2. Pursue the reach-scale analysis and design work needed to develop justified actions.
- 3. Make necessary modifications in design specifications for pond series habitat alterations so that they function primarily during base flow conditions in summer and during winter. Re-construction of pond margins to hold juvenile Chinook salmon during high flow conditions in June is not biologically justified and should not be part of the proposed work.

On June 18, 2012 a response was received from Bonneville that included the requested narrative (Qualification #1 above) and a SBT response to the other qualifications raised by the ISRP. On July 19, 2012, the Council received the ISRP review (ISRP document 2012-10). The ISRP found that the proposal met science review criteria with qualifications.

The ISRP found the response was thorough and complete in addressing the critical and technical issues raised in their previous review and that that the revised plan to modify the habitat in Pond Series 3 (PS3) is appropriate to implement at this time. Though the ISRP provided a favorable review for PS3, they qualified their recommendation that additional elements of the project will need additional information and review prior to implementation.

The SBT are proposing to revise the existing project proposal to incorporate a multi-year implementation plan. The multi-year implementation plan will address the additional information that the ISRP has requested. The ISRP is supportive of this approach and state that they look forward to receiving the following information in a revised project proposal.

- Further development includes biological objectives for focal species in terms of Viable Salmonid Population (VSP) parameters.
- Physical habitat objectives are developed in reach scale assessments consistent with the Tributary Analysis.
- Monitoring and evaluation is sufficient to evaluate fluvial geomorphic conditions following habitat construction and fish population response.

As part of the review, the ISRP provided general comments intended to strengthen the project as a whole and acknowledged the significant amount of work and coordination that has occurred recently to ensure that this project is successful.

On August 7, 2012, based on the ISRP review, the Council recommended support for the implementation of the Yankee Fork PS3 Side Channel action of this project. This recommendation was conditioned on the understanding that the additional information requested by the ISRP (ISRP document 2012-10), as outlined above, be addressed in a revised project proposal form, and that further project implementation will be contingent on a future review and approval process.

In December 2012 the Council initiated the Geographic Project review of habitat projects in the anadromous areas in the basin. Since the Yankee Fork project was just recently reviewed by the ISRP and received a Council recommendation the project was being considered contextually in the Geographic Review.

With time sensitivities for implementation of Pond Series 2 (PS2, the stream reach immediately downstream from PS3) during the 2013 field season and the opportunity to align their entire project scope to the ongoing geographic review the SBT targeted and submitted their revised proposal. The intent of the submittal is to address the conditions place on the project as part of the Council recommendation in August of 2012 and to receive review for the entire scope of the Yankee Fork Project.

On June 6, 2013 the ISRP provided their preliminary report associated with the Geographic category. As part of this report they requested a response from the SBT regarding the Yankee Fork project. Generally, the ISRP requested more information and detail regarding overwintering habitat, key habitat attributes and the relationship to the target fish and life stage. Due to the circumstances surrounding the project (e.g., contextual review and previous Council decision) and the time sensitivity to meet an in-stream work window in 2013 the ISRP conducted a review not linked to the final ISRP geographic review schedule.

On July 25, 2013 the ISRP provided their review (ISRP document 2013-9). The ISRP found the project meets scientific review criteria.

#### **ANALYSIS**

The ISRP found the response material to be complete and timely. This demonstrates the quality of the effort the SBT put forward during the response period to satisfy the information needs requested by the ISRP in the preliminary Geographic review. As part of the review, the ISRP also provided general comments intended to improve the project, stating that they should be considered in contracting, implementation, reporting and future reviews.

Based on the current and past ISRP reviews, the Council staff recommends that the Council support the implementation of the *Yankee Fork Salmon River Restoration* project.



## Yankee Fork Inter-Disciplinary Team

- JR Simplot Company
- US Forest Service
- Shoshone-Bannock Tribes
- Bonneville Power Administration
- Idaho Office of Species Conservation
- Trout Unlimited
- US Bureau of Reclamation
- Idaho Department of Fish and Game
- Idaho Parks Department

















# Pond Series 3, Fall 2012, implemented by OSC







### Pond Series 3, Fall 2012, implemented by OSC







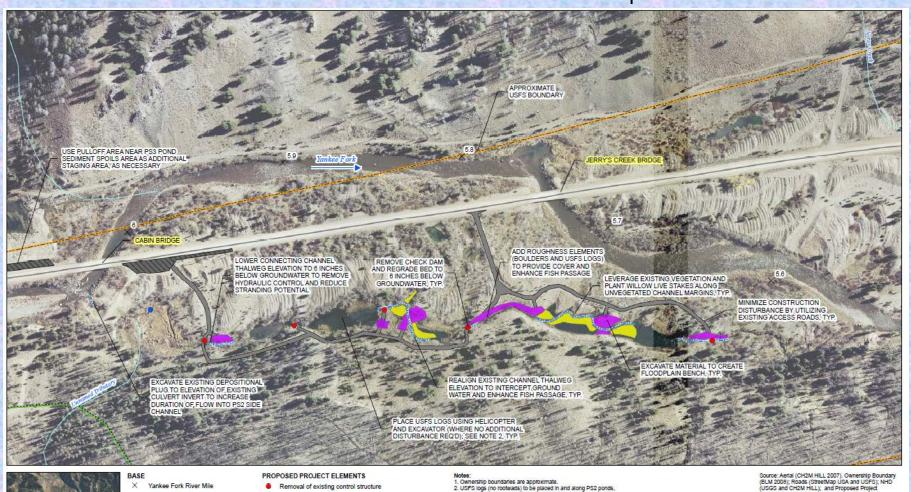






### Pond Series 2 - 2013

- Create stream channel
- Create flood-plain
- Remove control structures
- Create perennial channel





Yankee Fork Road

Yankee Fork Tributary

Approximate Private Property Boundary

- Removal of existing beaver dam
- Channel modification (vertical realignment)
- Floodplain creation (excavation)
  - Floodplain creation (fill)
  - Access Road
  - Staging Area

- 1. Ownership boundaries are approximate.
  2. USPS logs (no rootwads) to be piased in and along PS2 ponds, side charmes, and flooppains. Log source and quantity to be determined by Redamition, Idaho Office of Species Conservation, and Trout Unimited. The logs will be concentrated near seeps, where juvenile salmonids have been observed to congregate. The logs will not be anchored other than by burying,
- 3. Additional beaver dams may be identified and subject to removal
- prior to or during construction.

  4. Check dam rubble to removed from site.
- Final floodplain location, extents, and quantities to be determined during 60 percent design, with the goal to balance excavation

Elements (CH2M HILL and Reciamation 2013)

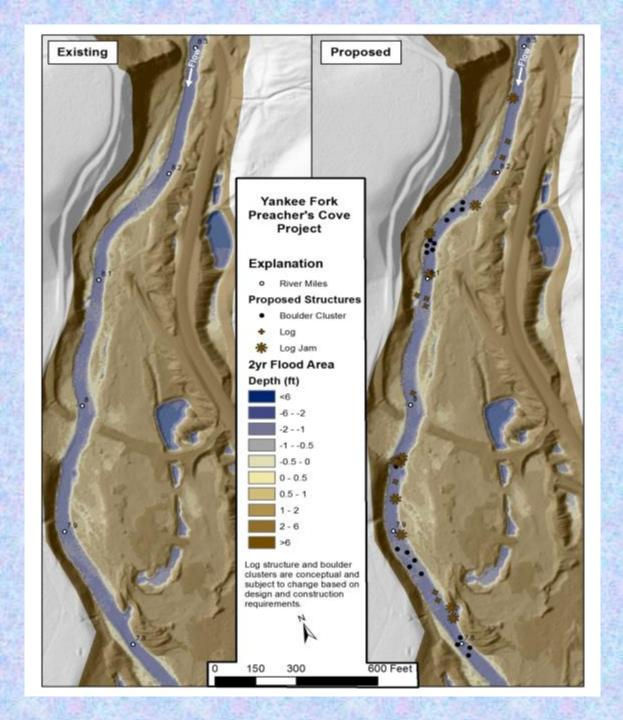


Exhibit 1. PS2 Side Channel Final Revised Conceptual Plan Yankee Fork of the Salmon River FINAL 2/11/13

# Preachers Cove 2014

### **In-stream Complexity**

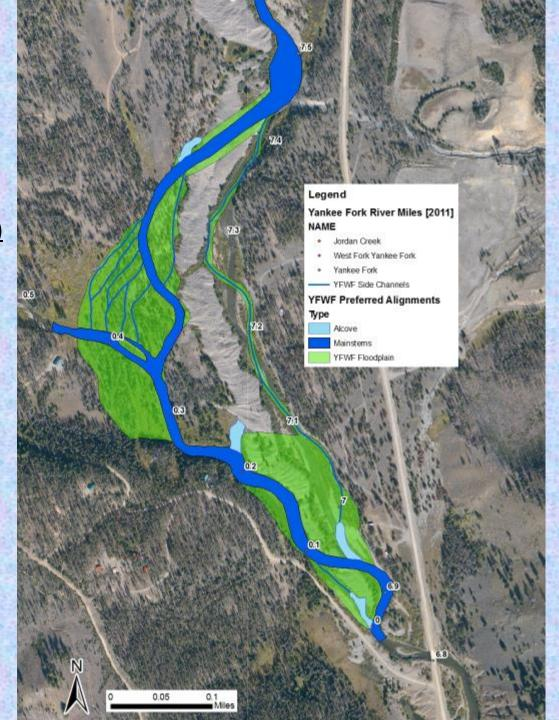
- Anchor rocks
- Seed with large wood
- Create habitat
  - Spawning
  - Summer Rearing
  - WinterConcealment



# West Fork Confluence 2015-2016

### Restoration (complexity/floodplain)

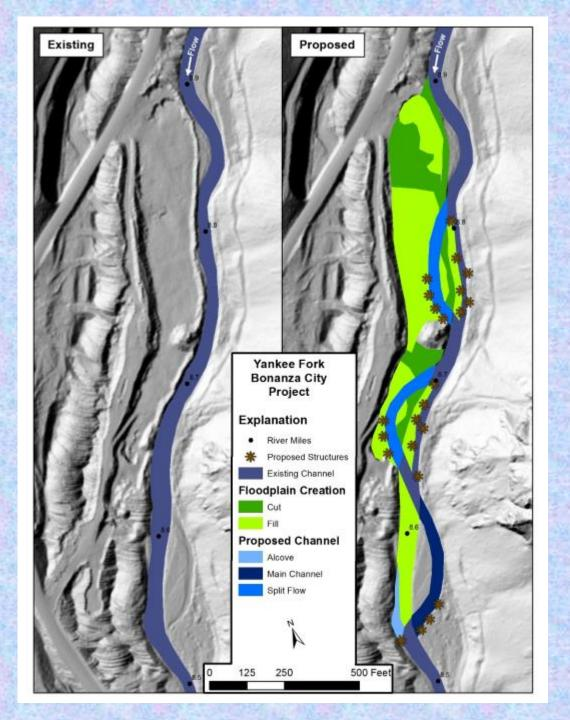
- Return main-stem to its historic location
- Create side-channel in current main-stem location
- Grade/create floodplain
- Re-activate floodplain
- Create habitat
  - Spawning
  - Summer Rearing
  - Winter Concealment



# Bonanza City 2017-2018

### In-stream Complexity/floodplain

- Anchor rocks
- Seed with large wood
- Increase sinuosity
- Grade flood-plain
- Create habitat
  - Spawning
  - Summer Rearing
  - Winter Concealment



### ISRP July 25, 2013 review

- Monitor usefulness of small trees used for cover on PS3 and incorporate findings into future projects
- Conduct localized monitoring that includes winter habitat use monitoring.
- Include summary of existing and target condition metrics in annual reports

